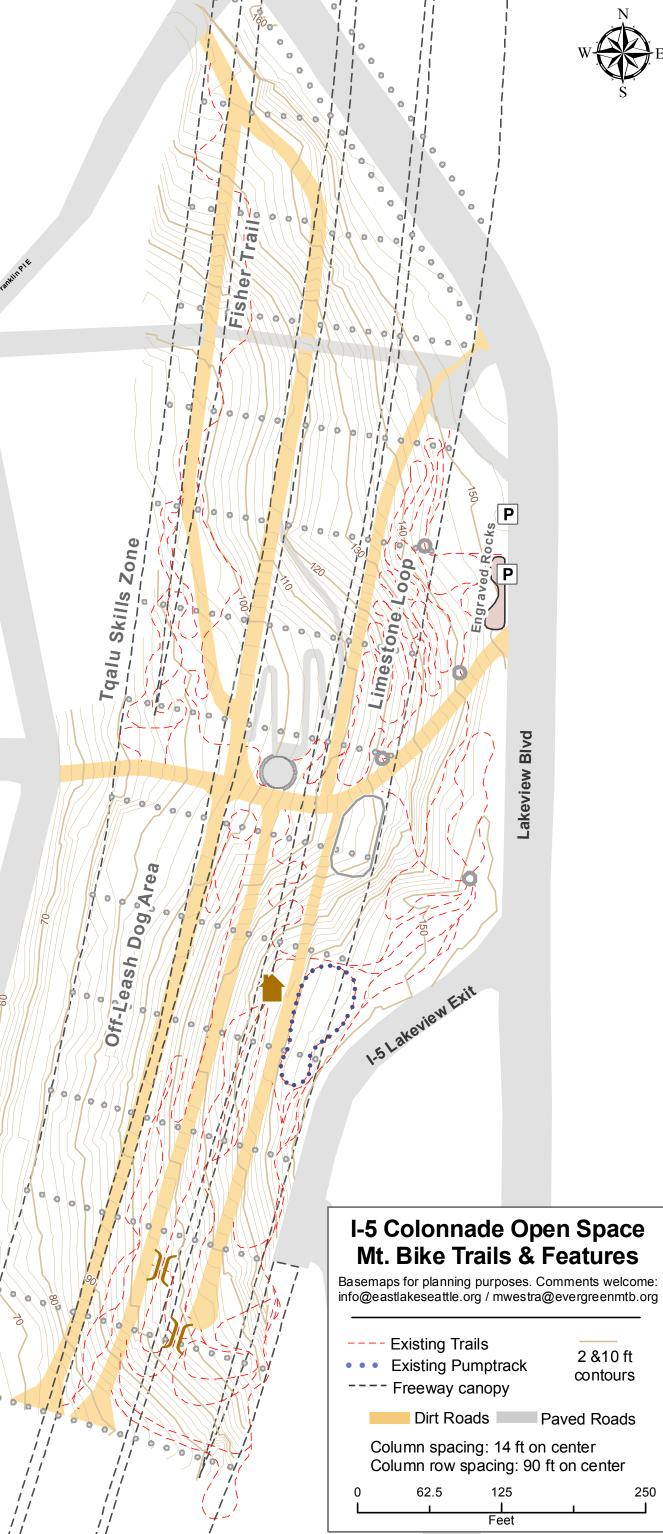
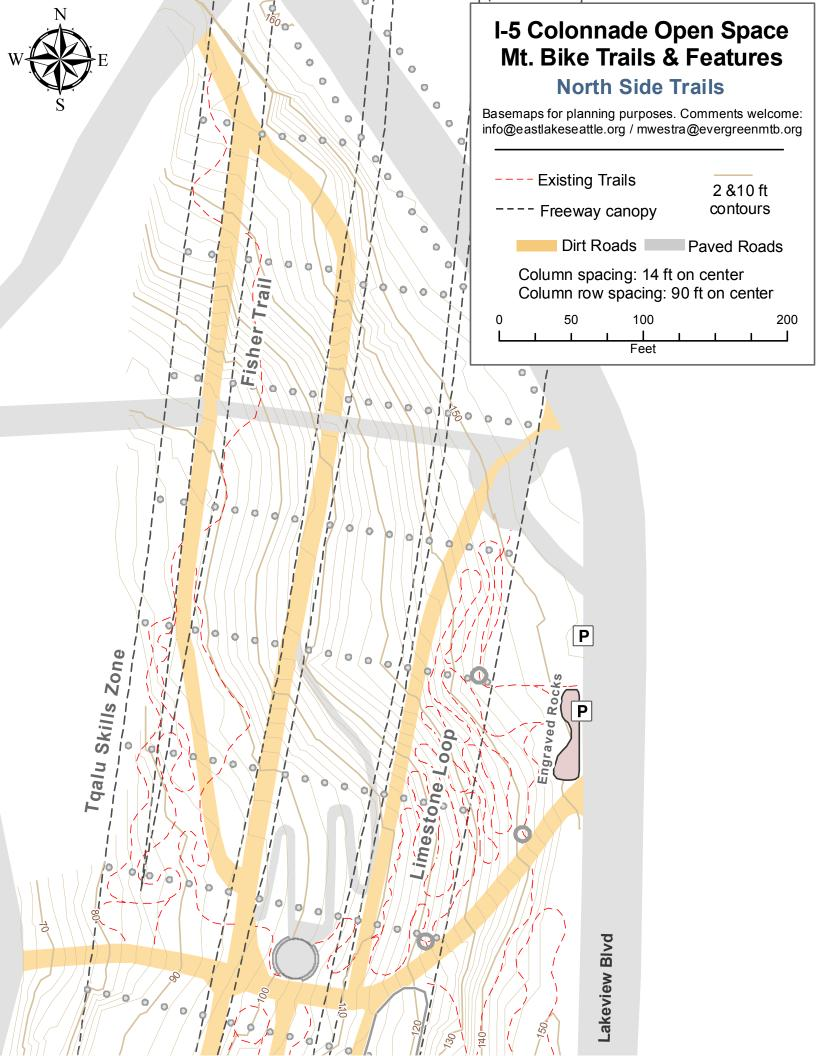
I-5 Colonnade Open Space 2015 Improvement Planning

- **1)** Basemaps of Existing Trails and Features
- 2) Recommendations from mountain biking community

Comments welcome. <u>mwestra@evergreenmtb.org</u> or <u>info@eastlakeseattle.org</u>









Lakeview Blvd

0

0000

Off?Leash Dog Area

Ģ

0

00

0 0

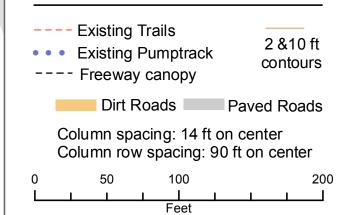
0

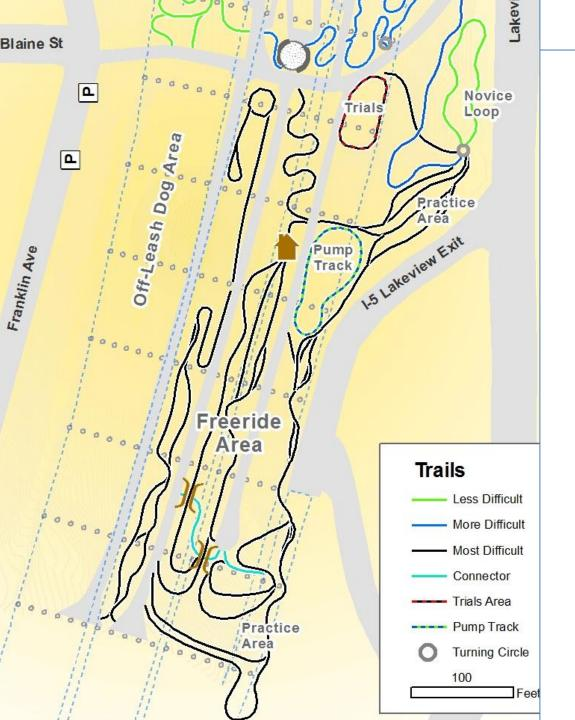
0

I-5 Colonnade Open Space Mt. Bike Trails & Features South Side Trails

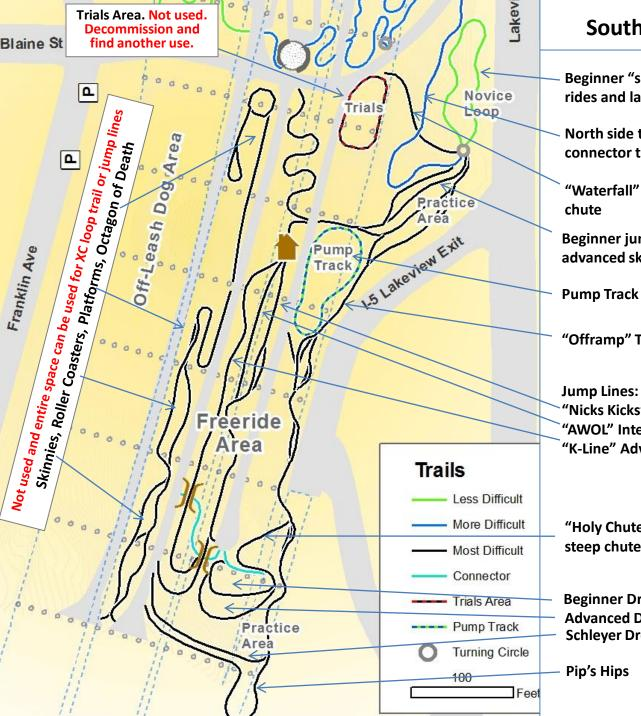
1-5 Lakeview Exit

Basemaps for planning purposes. Comments welcome: info@eastlakeseattle.org / mwestra@evergreenmtb.org





South Side – Existing Trails



South Side – Existing Trails Status

Beginner "skinnies" (log rides and ladder bridges)

North side to South side connector trail

"Waterfall" steep rock

Beginner jumps and advanced skinnies

"Offramp" Trail

"Nicks Kicks" Beginner ----"AWOL" Intermediate ---"K-Line" Advanced ---

"Holy Chute" concrete steep chute

Beginner Drop Zone ----Advanced Drop Zone ---Schleyer Drop ----

Reg use – but OK to re-build

Not used at all. High Priority: replace with XC trail or commuter trail

Not used at all. High Priority: Update with more desirable beginner & kid-friendly features.

Keep. Will be used when traffic grows and could be part of a future XC loop trail.

Min use. Low Priority. No action required. Open to other uses.

Not used at all. High Priority: Update with more desirable features.

Not used and in disrepair. Action: Rebuild or move.

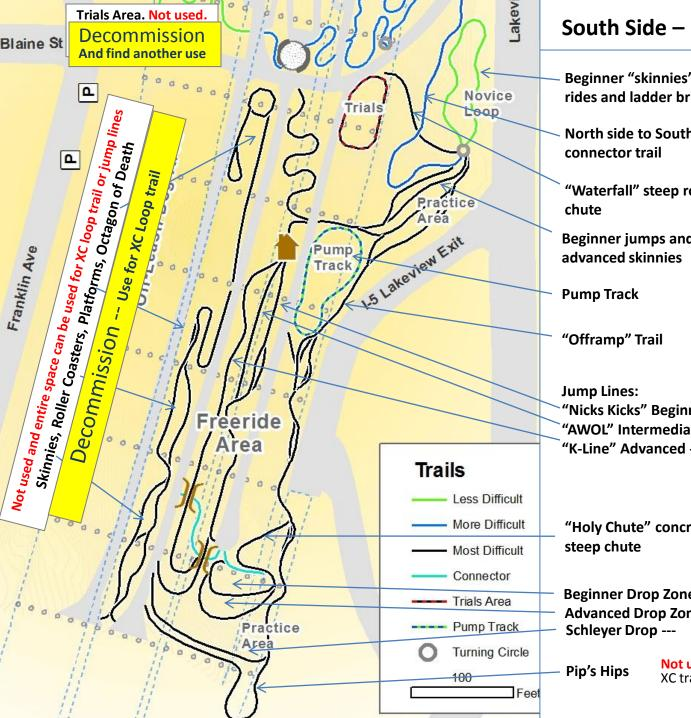
Min use. Low Priority. No action required, but could have much better use - e.g. XC loop trail, return path to Lakeview, etc.

High Use - but OK to re-build V Low Use – needs re-build Highest Use – last to modify

Over-run by homeless, campers, drug use and garbage dumping. Keep only if we can fix that.

Low Use – needs re-build

Reg use – but OK to re-build



South Side – Highest Priority Action

Beginner "skinnies" (log rides and ladder bridges)

North side to South side

"Waterfall" steep rock

Beginner jumps and

"Nicks Kicks" Beginner ----"AWOL" Intermediate ---"K-Line" Advanced ---

"Holy Chute" concrete

Beginner Drop Zone ----Advanced Drop Zone ---

> Not used at all. XC trail or comr

Pump Track

Keep. Will be used when traffic grows and could be part of a future XC loop trail.

Min use. Low Priority. No action required. Open to other uses.

Progressive DJs

Progressive DJs

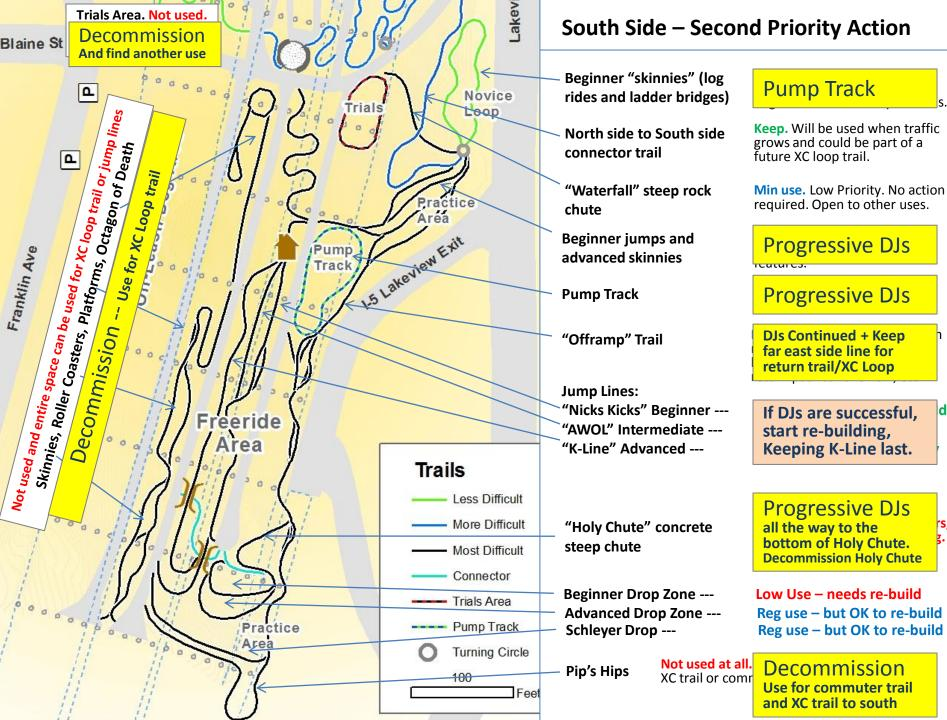
DJs Continued + Keep far east side line for return trail/XC Loop

High Use - but OK to re-build V Low Use – needs re-build Highest Use – last to modify

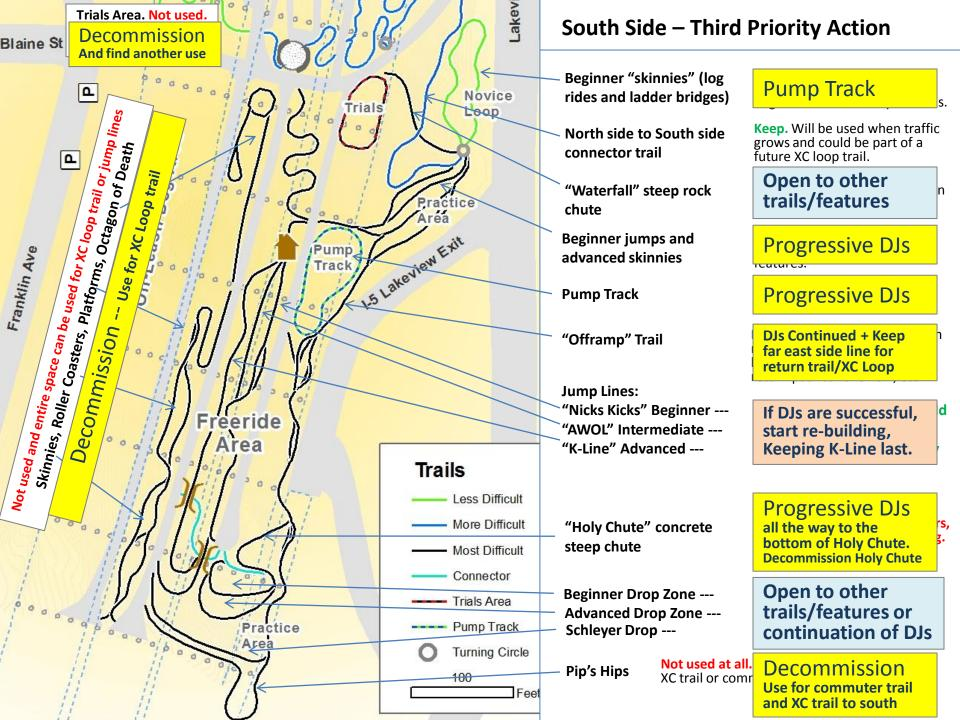
Progressive DJs all the way to the bottom of Holy Chute. **Decommission Holy Chute**

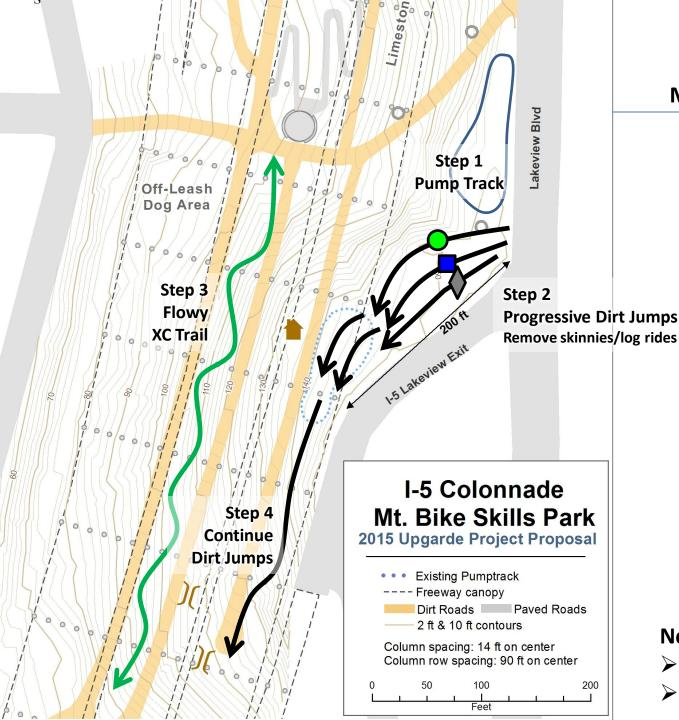
Low Use - needs re-build **Reg use – but OK to re-build** Reg use - but OK to re-build

Decommission Use for commuter trail and XC trail to south



d





South Side First Steps to Improve MTB Trails and Features

Need to think about: ≻Sprinklers ≻Expansion Joint Leaks Space for Progressive Dirt Jumps



Progressive Dirt Jumps Overlays (AJ Johnson's Sketch)

